# **ADC Maps on CD**

# Available now for GIS

NEW! ADC Maps on CD for Home and Office \*Coming Soon



# ADC MAP PRODUCTS ARE NOW AVAILABLE FOR YOUR COMPUTER

- ADC Maps on CD for GIS
- ESRI project files included

Who uses ADC Maps? State agencies, county governments, municipalities, professional service contractors, educational institutions, and libraries, to name just a few. ADC Maps on CD's powerful new features increase productivity and accuracy, deliver fast, robust solutions, and decrease travel time.





# **NEW!!**

# ADC Maps on CD for Home and Office

 ADC Maps on CD for Home and Office will be available soon to the general public

Retail price will be under \$40 per atlas



# ADC Maps on CD for GIS

- Single User License for 1 Atlas \$250
- Single User License for 5 Atlases \$995 (under \$200 each)
- Single User License for All of Maryland \$3,995 (under \$167 each)
- Updates are free for 90 days and are available beyond 90 days at 40% of the Original License
- NEW! County Government License (Covers all County Departments) –
  for \$7,995 annual license Cover all Departments within the County,
  Police, Fire, DPW, Planning, IT, Libraries, Schools, etc. Instead of
  licensing each Department separately



### ADC MAP DATA and SOFTWARE PRODUCTS

- Georeferenced .tif files
- ADC Grid
- ADC Index/Gazetteer included





#### FEATURES AND BENEFITS

- Perform location lookups quickly with "point and click" map indices
- Direct "zoom" takes users quickly from any street address or point of interest directly to map destination
- Includes street locations, schools, hospitals, churches, points of interest, parks, locator grids, and more
- Offers flexibility of printing maps in any size, shape, and scale
- Maps registered to ADC's standard grid and also to MD State Plane Coordinate System enabling precise image positioning and reference points that correlate locations to a variety of mapping overlays
- Enables concurrent usage of ADC maps with data such as surveys, property lines, tax assessments, flood plains, population data, delivery routes, sales regions, etc.



## FEATURES AND BENEFITS (CONTINUED)

- Allows integrated solution by linking to ArcGIS, ArcView, MDProperty View, and other geospatial data
- Available for Maryland, Northern Virginia, Delaware and Washington DC; other areas upon request
- CD includes maps, indices, and coordinate systems in TIFF and TFW (world file) format at 200 DPI with 16 bit images (data are current as of publication date)



#### ADC MAP AVAILABILITY

All Maryland Counties

including Allegany and Garrett plus the 50 mile radius map of Baltimore

\* coming soon Chesapeake Bay nautical Chart Map

All available Virginia Counties and ADC vicinity Maps

including 50 mile radius of Washington DC

**All Delaware Counties** 

Pennsylvania

Philadelphia

Lancaster

**Bucks** 

Montgomery

\*more coming



### HOW CAN YOU USE ADC DIGITAL DATA?

- Power users
  - GIS specialists
- Casual users
  - Computer users who frequently use ADC map data but who are not GIS specialists
- Special users
  - Companies that deliver products or send their employees to a particular address (dispatchers)
- General public
  - People who want to use ADC map data with their home computer



#### POWER USERS

- Use ArcGIS or ArcView (Environmental Systems Research Institute)
- ADC Digital Maps using ArcView provide for background transparency so that you can view ADC maps overlaid on other digital geospatial data
- Works with MdPropertyView Data (Maryland Department of Planning)
- Transparency tool included turn off background colors etc.



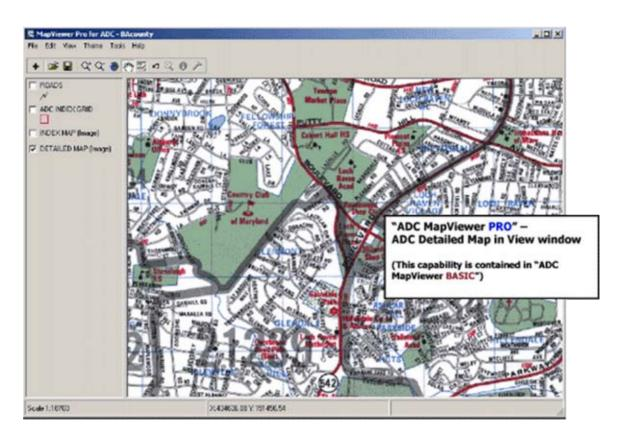
#### CASUAL USERS

- Easy-to-use software tools available for use with ADC map data
  - MapViewer Basic
  - MapViewer Advanced
    - All Basic functions plus the ability to search the index (gazetteer) in the back of the ADC Atlas
  - MapViewer Pro
    - All Advanced functions plus the ability to search by individual addresses
  - ADC Grid Look-up BASIC, ADVANCED and PRO versions
  - New! Home and Office Use "ADC Maps on CD" will be available soon to the General Public.



# MapViewer BASIC – FREE with purchase of ADC Maps on CD License

- View
- •Zoom
- •Pan
- Print maps
- Copy to Clipboard
- Save projects



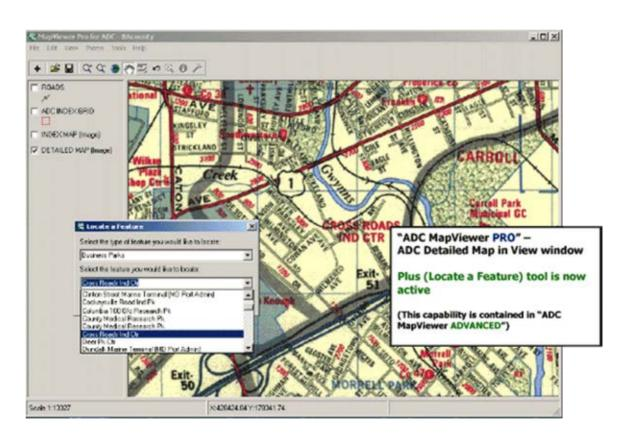


# MapViewer ADVANCED

All the functionality of MapViewer BASIC plus

Look up features from the ADC Index located in the back of the ADC book maps

Cost - \$49.95



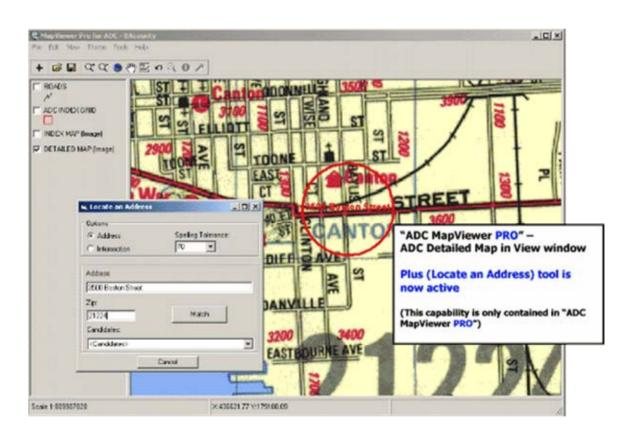


## MapViewer PRO

All of the functionality of MapViewer BASIC and ADVANCED plus

Look up individual addresses

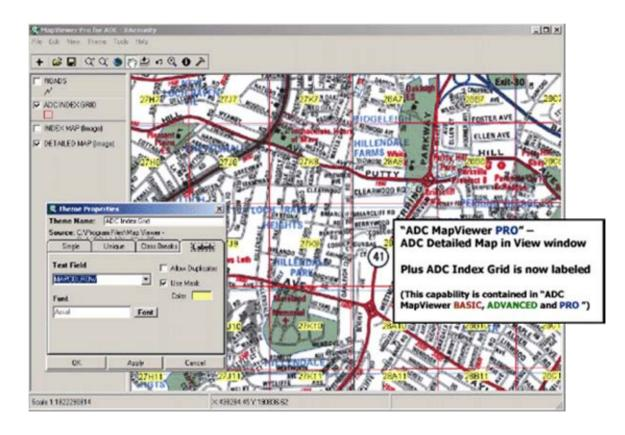
\$250 Single User License





# MapViewer BASIC, ADVANCED and PRO continued

Turn on the ADC Grid and the ADC Page, Column and Row appear on the map





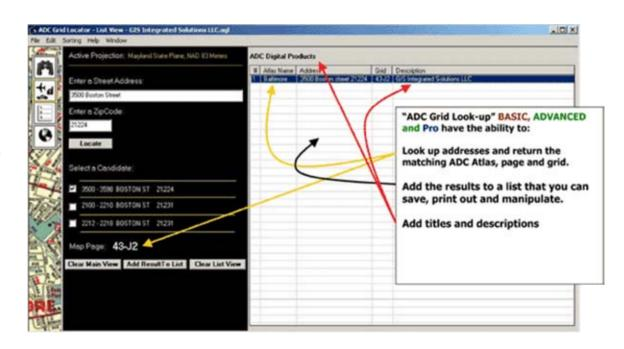
#### Software for SPECIAL USERS

- Tools for dispatchers
  - Grid Look-up Basic
    - Locate an address and identify the ADC map book page and grid
    - Store addresses in a database along with the grid, add descriptions, mark as complete/delivered, and re-order list
  - Grid Look-up Advanced
    - All Basic functions plus the ability to find the ADC map book page and grid for items in ADC's index (gazetteer)
    - Basic and Advanced versions only require a license for ADC Grid files
  - Grid Look-up Pro
    - All Advanced functions plus the addition of the ADC map with selected addresses
    - Requires a full ADC Maps on CD license



#### GRID LOOK-UP BASIC

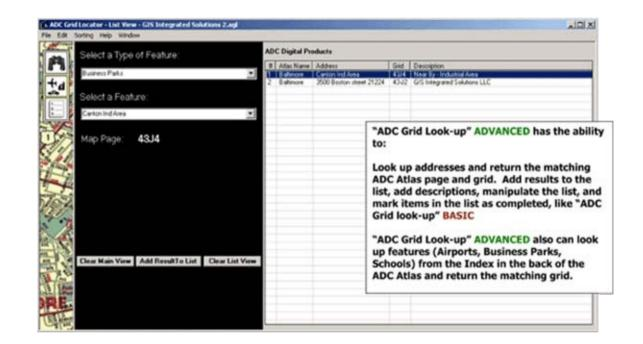
- Enter address and software will return the ADC atlas, page, column and row and add result to the list
- Enter descriptions to the result on the list
- •Mark as complete as in a delivery has been completed
- Resort the list
- Save the list for repeat deliveries
- •Requires ADC Grid file license \$100 per atlas





#### GRID LOOK-UP ADVANCED

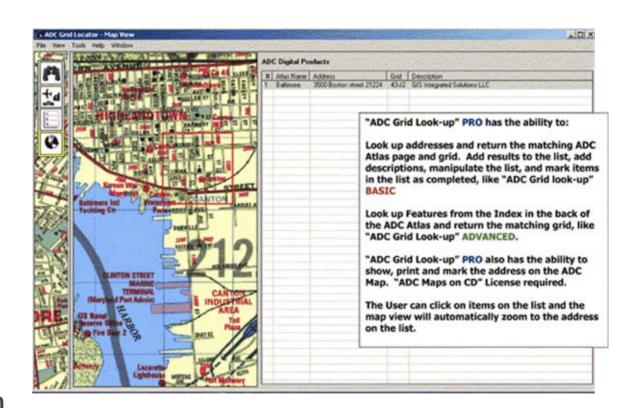
- •All the features of ADC Grid Look-up BASIC plus look-up by the ADC index to find the resulting atlas, page, column and row
- •Requires ADC Grid file license \$100 per atlas





#### GRID LOOK-UP PRO

- •All the capabilities of ADC Grid Look-up BASIC and ADVANCED plus now right click on list results and show map and the ADC Grid Look-up PRO software will display the result on the ADC map in the window
- Print maps
- Save results
- •Requires ADC Maps on CD license \$250 per atlas for single user





#### COMING SOON ... ADC MAPS ON THE WEB

#### **ADC MAPS ON THE WEB**

Coming Soon

ADC maps will soon be available on a subscription membership basis. A great service for libraries, county governments and other locations where drop-in users need access to street maps.



## OTHER PRODUCTS

- Combine ADC map data with ...
  - Landsat 12.5 meter Thematic Mapper/Panchromatic imagery color composite
  - MdPropertyView



# Sample ADC MAP DATA Licenses <a href="http://www.adcmaps.com/cd\_products\_prices.htm#data">http://www.adcmaps.com/cd\_products\_prices.htm#data</a>

Single User License for one Atlas - \$250

Departmental License (4 – 15 Users) for one Atlas - \$995

Agency Site License (16+ Users) for one Atlas - \$1,295

Discounts are available for multiple Atlas purchases

Please visit <a href="http://www.adcmapsoncd.com">http://www.adcmapsoncd.com</a>

NEW County Government Annual Unlimited License \$7,995

Covers all County Government Users with one license!

No longer is it necessary for Police, Fire, DPW, Schools, Libraries, or IT Departments to license separately



# Sample ADC SOFTWARE Licenses

Mapviewer BASIC is sent FREE with all data licenses.

MapViewer ADVANCED - \$49.95

 Includes tool to look up features by the index (gazetteer) in the back of the ADC Map books

Mapviewer PRO - \$250

 Includes all of the tools of Mapviewer BASIC and ADVANCED plus includes the ability to look up individual addresses

Grid Look-up Software – visit <u>www.adcmapsoncd.com</u>



### FOR ADDITIONAL INFORMATION

GIS Integrated Solutions LLC 3500 Boston Street, Suite 212

Baltimore, Maryland 21224

(410) 524-1550

(410) 524-1551 (fax)

info@gisintegratedsolutions.com

http://www.gisintegratedsolutions.com and

http://www.adcmaps.com

